

FLOOD HAZARD INFORMATION

SEE FIS REPORT FOR ZONE DESCRIPTIONS THE INFORMATION DEPICTED ON THIS MAP AND SUPPORTING **DOCUMENTATION ARE ALSO AVAILABLE IN DIGITAL FORMAT AT** HTTP://MSC.FEMA.GOV

Without Base Flood Elevation (BFE)

With BFE or Depth Zone AE, AO, AH, VE, AR SPECIAL FLOOD Regulatory Floodway HAZARD AREAS 0.2% Annual Chance Flood Hazard, Areas of 1% annual chance flood with average depth less than one foot or with drainage areas of less than one square mile Zone X **Future Conditions 1% Annual Chance Flood Hazard** *Zone X* OTHER AREAS OF Area with Reduced Flood Risk due to Levee FLOOD HAZARD **See Notes.** Zone X Areas Determined to be Outside the **0.2% Annual Chance Floodplain** *Zone X* OTHER **AREAS Area of Undetermined Flood Hazard** *Zone D*

----- Channel, Culvert, or Storm Sewer Accredited or Provisionally Accredited Levee, Dike, or Floodwall **GENERAL** STRUCTURES | William Non-accredited Levee, Dike, or Floodwall 18.2 Cross Sections with 1% Annual Chance

17.5 Water Surface Elevation (BFE) **Coastal Transect Coastal Transect Baseline** —- Profile Baseline **Hydrographic Feature** ----- 513 ---- Base Flood Elevation Line (BFE) **Limit of Study** OTHER


Jurisdiction Boundary

FEATURES

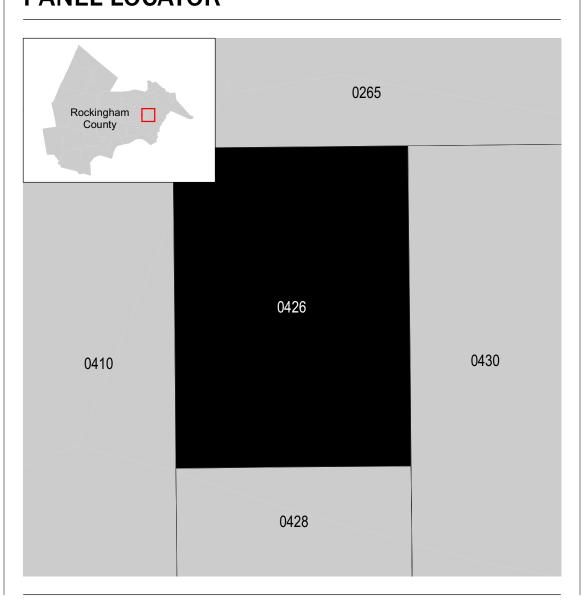
For information and questions about this map, available products associated with this FIRM including historic versions of this FIRM, how to order products or the National Flood Insurance Program in general, please call the FEMA Map Information eXchange at 1-877-FEMA-MAP (1-877-336-2627) or visit the FEMA Map Service Center website at http://msc.fema.gov. Available products may include previously issued Letters of Map Change, a Flood Insurance Study Report, and/or digital versions of this map. Many of these products can be ordered or obtained directly from the website. Users may determine the current map date for each FIRM panel by visiting the FEMA Map Service Center website or by calling the FEMA Map Information eXchange. Communities annexing land on adjacent FIRM panels must obtain a current copy of the adjacent panel as well as the current FIRM Index. These may be ordered directly from the Map Service Center at the number listed above.

For community and countywide map dates refer to the Flood Insurance Study report for this jurisdiction. To determine if flood insurance is available in the community, contact your Insurance agent or call the National Flood Insurance Program at 1-800-638-6620.

Base map information shown on this FIRM was provided in digital format by the United States Geological Survey (USGS). This information was derived from digital orthophotography at a 1-foot resolution from photography dated 2010.



PANEL LOCATOR



FEMA National Flood Insurance Program S ZONE X

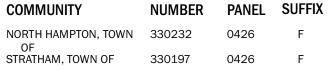
NATIONAL FLOOD INSURANCE PROGRAM

FLOOD INSURANCE RATE MAP **ROCKINGHAM COUNTY, NEW HAMPSHIRE** (ALL JURISDICTIONS)

PANEL **426** of **681**



Panel Contains:



PRELIMINARY 4/9/2014

> **VERSION NUMBER** 2.2.2.1 **MAP NUMBER** 33015C0426F **MAP REVISED**